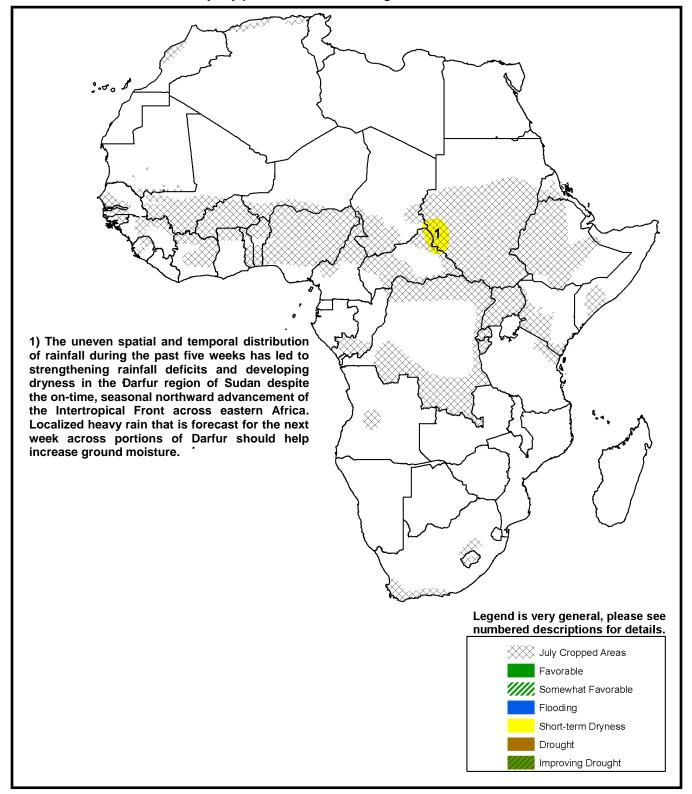






## Climate Prediction Center's Africa Hazards Outlook For USAID / FEWS-NET July 14 – July 20, 2011

- Ethiopia and central Sudan receive below-average rainfall, increasing thirty-day rainfall deficits.
- Rains increase across recently dry portions of western Niger and eastern Burkina Faso.



## Below-average rains fell over much of eastern Africa.

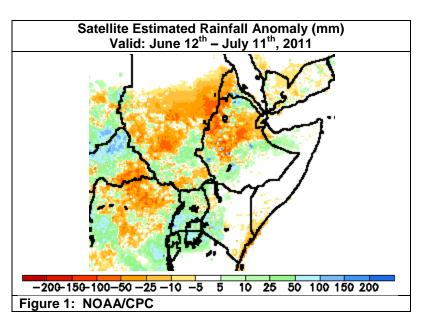
During the past seven days, rainfall across eastern Africa was generally below-average over most locations. The heaviest rainfall (> 50 mm) occurred across western Sudan and the Tigray, Amhara, and Benishangul-Gumaz departments of Ethiopia. Elsewhere, in central and southern Sudan and western Ethiopia, moderate, yet below-average, rain (10-30 mm) was recorded. In addition, the weekly precipitation was belowaverage over most of central Sudan and northern/central Ethiopia. The lack of rainfall helped increase thirty-day rainfall deficits over much of central and southwestern Sudan, and the Tigray, Amhara and the Afar regions of Ethiopia. Moderate, thirty-day rainfall deficits (25-100 mm) are present across southern Darfur in Sudan and along the Ethiopia/Sudan border in northwestern Ethiopia. However, rainfall already received in past weeks across northwestern Ethiopia should be enough for cropping activities. Lower thirty-day rainfall deficits (10-50 mm deficits) also exist over the Afar region of Ethiopia which is indicative of a slow start to the rains season over the region (Figure 1). Further south, below-average Hagaa rains over southern Somalia have further exacerbated dry conditions.

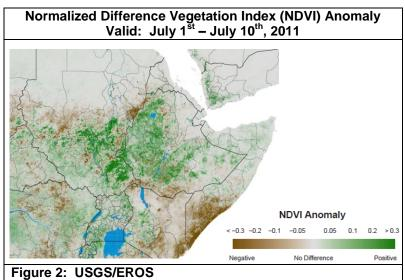
The below-average precipitation during the beginning of July has affected vegetation growth over portions of eastern Africa according to analysis of the Normalized Difference Vegetation Index (NDVI) anomalies. While rainfall has been plentiful over much of Ethiopia which has led to an increase in vegetation growth, the lack of rainfall over central and western portions of Sudan has led to an increase in localized dryness as shown by negative NDVI anomaly values (**Figure 2**). Rains have been slow to develop across central and western Sudan even though the Intertropical Front (ITF) has progressed northward at a pace similar to climatology.

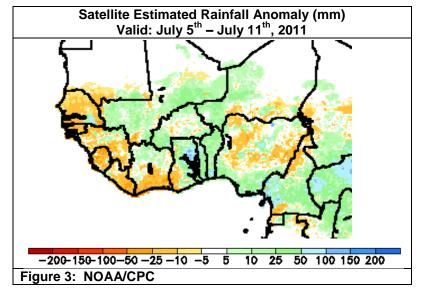
An increase in rainfall is forecast over drier portions of western Sudan during the next week while heavy rain (> 50 mm) is expected across western Ethiopia. However, light to moderate rain (5-20 mm) is forecast over central and southern Sudan likely increasing rainfall deficits.

## Above-average rain is observed in Burkina Faso and western Niger.

Widespread heavy rainfall (> 50 mm) was observed across central portions of West Africa during the past week including areas in eastern Burkina Faso and western Niger where rainfall deficits had been growing during the past several weeks. In addition, above-average weekly rain was observed across Guinea, Cote D'Ivoire, Ghana, Togo, Benin and southern Nigeria. Torrential daily rainfall in Lagos, Nigeria caused flooding and fatalities. In contrast, moderate but below-average rain was observed across central/northern Nigeria which has increased thirty-day rainfall deficits although rains have been frequent. Further west, light rains were recorded across Senegal, Guinea, Sierra Leone and Liberia increasing rainfall deficits (Figure 3). Forecasts for the next week indicate a second week of light, below-average rainfall (< 15 mm) across Senegal with moderate to heavy rain (> 20 mm) expected across Cote D'Ivoire, Burkina Faso, Ghana, Togo, Benin and Nigeria. Light to moderate rain (5-30 mm) is also forecast for southern Niger.







Note: The hazards outlook map on page 1 is based on current weather/climate information and short and medium range weather forecasts (up to 1 week). It assesses their potential impact on crop and pasture conditions. Shaded polygons are added in areas where anomalous conditions have been observed. The boundaries of these polygons are only approximate at this continental scale. This product does not reflect long range seasonal climate forecasts or indicate current or projected food security conditions.

FEWS NET is a USAID-funded activity whose purpose is to provide objective information about food security conditions. Its views are not necessarily reflective of those of USAID or the U.S. Government. The FEWS NET weather hazards outlook process and products include participation by FEWS NET field and home offices, NOAA-CPC, USGS, USDA, NASA, and a number of other national and regional organizations in the countries concerned. Questions or comments about this product may be directed to Wassila.Thiaw@noaa.gov or 1-301-763-8000 x7566. Questions about the USAID FEWSNET activity may be directed to Gary Eilerts, USAID Program Manager for FEWSNET, 1-202-219-0500 or geilerts@usaid.gov.