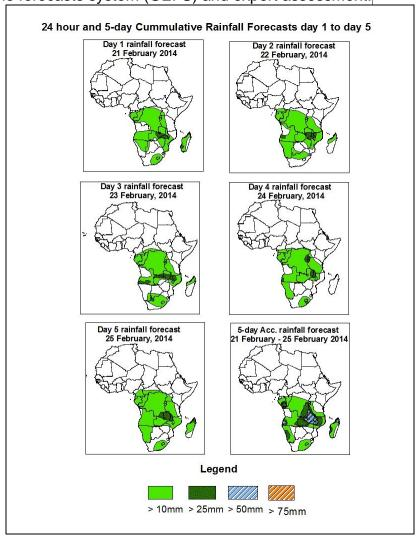


NCEP Contributions to the WMO Severe Weather Forecasting Demonstration Project (SWFDP) and to the African Monsoon Multidisciplinary Analysis (AMMA) Initiative

1.0. Rainfall Forecast: Valid 06Z of 21 February – 06Z of 25 February, 2014. (Issued at 1600Z of 20 February 2014)

1.1. Twenty Four Hour Cumulative Rainfall Forecasts

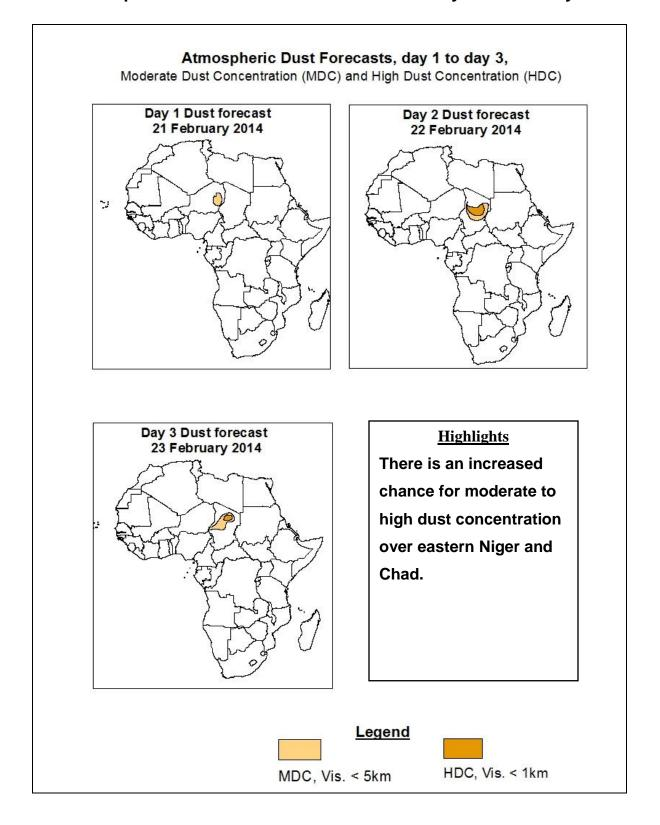
The forecasts are expressed in terms of 75% probability of precipitation (POP) exceeded, based on the NCEP/GFS and UK Met Office NWP outputs, and the NCEP global ensemble forecasts system (GEFS) and expert assessment.



Summary

In the coming five days, lower-tropospheric wind convergences across Central and southern Africa countries are expected to enhance rainfall in the regions. Hence, there is an increased chance for moderate to heavy rainfall over eastern Angola, Gabon, Congo Brazzaville, Tanzania, Namibia, Zambia, Malawi, South Africa, DRC and northern Mozambique.

1.2. Atmospheric Dust Forecasts: Valid 21 February - 23 February 2014



1.3. Model Discussion: Valid from 00Z of 20 February 2014

Model comparison (GFS and UKMET Valid from 00Z: 19 February 2014) shows general agreement in terms of depicting positions of the northern and southern hemisphere subtropical highs, while they showed slight differences in depicting their intensity.

The St. Helena High Pressure System is expected to relax slightly with its central pressure value decreasing from 1026 Hpa to 1020 Hpa, according with the GFS model, and 1028 Hpa to 1024 Hpa according the UKMET model. This will result in increased rains over Angola, Namibia and Parts of South Africa.

According to both the GFS model and the UKMET model, the Mascarene high pressure is expected to relax mainly due to the southward movement of the tropical with its central pressure value changing from 1024 Hpa to 1020Hpa. The cyclone is expected to divert much of the rains away from Zimbabwe, South Mozambique, Tanzania and Kenya during much of the forecast period.

At 850hpa level, Moderate to strong convergence is expected over Democratic Republic of Congo (DRC), Cameroon, Congo Brazzaville, Central Africa Republic (CAR), Namibia, Uganda, Zambia, Angola, Tanzania, Malawi, Mozambique, South Africa and Madagascar.

At 500hpa level, level, troughs associated with mid-latitude frontal system starting over Algeria and propagating eastward is persistence during the forecast period. These interactions are expected to result to light rains over Senegal, Mauritania, Mali, Guinea and Gambia during the period of forecast.

At 200hpa level, the sub-tropical Westerly Jet mainly (with wind speed >70 knots and <150 knots), extending between Senegal, Mauritania, Algeria, and Egypt, and across, Mali, Niger, Tunisia, North Sudan and Libya persist during the forecast period. In the south, the sub-tropical westerly Jet (with 90-110 kts wind speed) is expected on rare occasions over South Africa and Indian Ocean.

In the coming five days, lower-tropospheric wind convergences across Central and southern Africa countries are expected to enhance rainfall in the regions. Hence, there is an increased chance for moderate to heavy rainfall over Angola, Gabon, Congo Brazzaville, Tanzania, Namibia, Zambia, Malawi, South African and DRC.

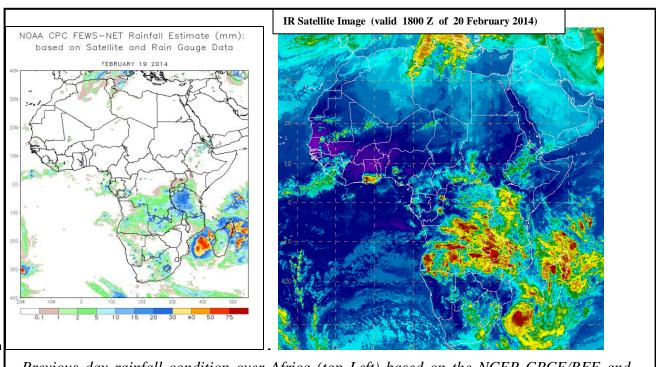
2.0. Previous and Current Day Weather Discussion over Africa (19 February 2014 – 20 February 2014)

2.1. Weather assessment for the previous day (19 February 2014)

During the previous day, moderate to heavy rainfall was observed over local areas in Congo, , Angola and DRC, portions of Zambia, many parts of Tanzania, the Mozambique Channel, and northern Madagascar.

2.2. Weather assessment for the current day (20 February 2014)

Intense clouds were observed over parts of Central and East Africa, and portions of the southern Africa countries.



Previous day rainfall condition over Africa (top Left) based on the NCEP CPCE/RFE and current day cloud cover (top right) based on IR Satellite image

Author: Juliana Paixao, (Centro de Previsao de Tempo-Angola / CPC-African Desk); juliana.paixao@noaa.gov