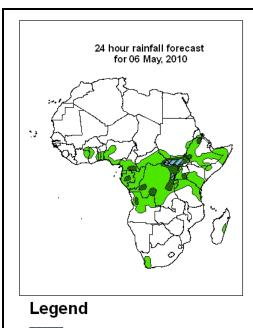


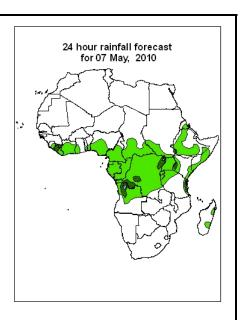
NCEP Contributions to the WMO Severe Weather Forecasting Demonstration Project (SWFDP) and to the African Monsoon Multidisciplinary Analysis (AMMA) Initiative

1.0. Rainfall Forecast: Valid, 06Z of 06 May - 06Z of 08 May 2010, (Issued at 14:00EST of 05 May 2010)

1.1. Twenty Four Hour Cumulative Rainfall Forecasts

The forecasts are expressed in terms of probability of precipitation (POP) exceedence based on the NCEP, UK Met Office and the ECMWF NWP outputs, the NCEP global ensemble forecasts system (GEFS) and expert assessment.



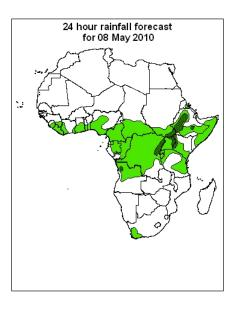




> 10mm per day

Summary

Due to low level convergence in central Africa regions many places in DRC and adjoining areas are expected to receive moderate to heavy rainfall through 24 to 72 hours. Besides, southern Sudan, parts of Ethiopia, Uganda, Kenya, southern Somalia and eastern Tanzania are expected to receive light to moderate showers through 24 to 72 hours. The coastal regions of the Gulf of Guinea will also continue receiving light to moderate rainfall in the coming three days.



1.2. Models Comparison and Discussion - Valid from 00Z of 05 May 2010

A localized low pressure system located west of Algeria with central pressure value of 1005mb is expected to persist while slightly deepening in 24 to 48 hours. This low pressure is expected to move slightly eastwards while deepening further in 48 to 72 hours. A low pressure with central pressure value of 1011mb located over east of Mediterranean Sea is expected to persist while deepening in 24 to 48 hours. Low pressures located in the Red Sea and Gulf of Aden with central pressure values of 1004mb and 1006mb, respectively, are expected to maintain their position while slightly deepening through 24 to 72 hours. A low pressure system, with central pressure value of 1006mb, located off the coast of Somalia is expected to maintain its position through 24 to 72 hours. A low pressure system with central pressure value of 1011mb located along the coasts of Angola is expected to persist with slight change through 24 to 72 hours. On the other hand, a localized high pressure system with central pressure value of 1019mb located over South Africa is expected to persist with slight change in 48 to 72 hours. A sub tropical high pressure systems with central pressure values of 1022mb and 1019mb located over southern Atlantic and southern Indian Ocean, respectively are expected to develop in 72 hours. The equatorial trough is expected to maintain its position with central pressure values of 1005mb in the Gulf of Guinea, 1004mb over Central Africa Republic and 1006mb over southern Sudan through 24 to 48 hours. The heat low over Sudan, with central pressure value of 1005mb is expected to maintain its position with slight change through 24 to 72 hours.

At 850mb level, the mid latitude trough located between 10°W to 0° along is expected to persist in 24 to 48 hours. Another trough located between 10°E to 20°E is expected to move eastwards in 24 to 48 hours. Both troughs are expected to retreat upwards while giving a way to the sub tropical anticyclone dominating the northern Africa regions in 48 to 72 hours. The northeasterly and southwesterly trade winds are expected to converge near 10°N latitude in the region between coastal West Africa and Sudan through 24 to 72 hours. Meanwhile, the southeasterly winds from the periphery of the anticyclone in the Indian Ocean are expected to continue carrying moisture towards a strong lower level convergence in East Africa through 24 to 72 hours.

At 500mb level, a mid-latitude westerly trough, located between 20°E and 20°E longitude, is expected to move eastwards while deepening in eastward back hanged to reach up to 20°N latitude in 24 to 48 hours. This trough is expected to move further

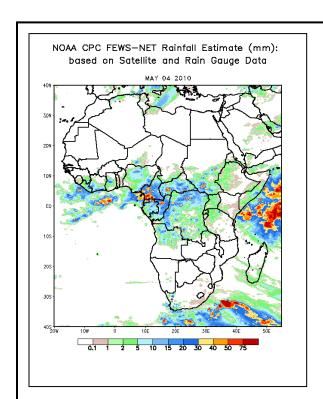
eastwards in 48 to 72 hours. On the other hand, the mid tropospheric Anticyclonic circulation is expected to dominate the northern Africa regions through 24 to 72 hours. In the southern hemisphere, a zonal pattern in the mid-latitude westerlies dominates the flow in the sub-tropical regions through 24 to 72 hours.

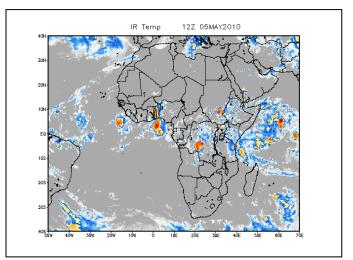
At 200mb, the flow in the northern Africa regions is expected be more or less zonal through 24 to 48 hours, while becoming wavy in 48 to 72 hours. On the other hand, the wind flow in the southern hemisphere is expected to be zonal through 24 to 72 hours. In the northern hemisphere, the maximum wind speed associated with this flow is expected to exceed 110 knots across western Morocco to central Algeria, western Algeria to northern coast of Libya and central Algeria to coast of Libya, while exceed 90 knots across coast of Northwest Africa to central Libya, east of Egypt to western Asia, northern Atlantic Ocean to eastern Libya and southwest of Algeria to east of Mediterranean Sea. In the southern hemisphere, the maximum wind speed is expected to exceed 130 knots in the region between near 0° to 10°E longitude, while exceed 110 knots between 10°W to 20°E and 10°W to 30°E longitude. The maximum wind speed exceeds 90 knots in the region between 10°W to 25°E and 10°W to 30°E longitude in 24 to 72 hours. The speed of the jet wind is expected to weaken in 48 to 72 hours in association with an east ward propagating the westerly wave.

Due to low level convergence in central Africa regions many places in DRC and adjoining areas are expected to receive moderate to heavy rainfall through 24 to 72 hours. Besides, southern Sudan, parts of Ethiopia, Uganda, Kenya, southern Somalia and eastern Tanzania are expected to receive light to moderate showers through 24 to 72 hours. The coastal regions of the Gulf of Guinea will also continue receiving light to moderate rainfall in the coming three days.

2.0. Previous and Current Day Weather Discussion over Africa (04 May 2010 – 05 May 2010)

- **2.1. Weather assessment for the previous day (04 May 2010):** During the previous day, moderate to heavy rains was observed over Cameroon, Equatorial Guinea, northern Nigeria, Central African Republic, southern part of Sudan, central part of Congo, northern parts of DRC and southwestern part of South Africa.
- **2.2. Weather assessment for the current day (05 May 2010):** Isolated intense clouds are observed over Togo, Benin, much of DRC, southern Sudan, much of the northern half of Ethiopia, Uganda, southern half of Kenya, eastern Tanzania, Burundi and northeastern part of Angola.





Previous day rainfall condition over Africa (Left) based on the NCEP CPCE/RFE and current day cloud cover (up) based on IR Satellite image

Author(s): Solomon Yohannes (National Meteorological Agency of Ethiopia / CPC-African Desk)

Disclaimer: This bulletin is for training purposes only and should be used as guidance. NOAA does not make forecasts for areas outside of the United States.